Viewpoint Location Map



Far North Solar Farm Ltd Greytown

• Viewpoint 01 Moroa Road East

(E)382096.308 (N)778438.535

• Viewpoint 02 Settlement Road

(E)381116.848 (N)777645.524

• Viewpoint 03 Battersea Road

(E)381832.703 (N)777879.691

• Viewpoint 04 Bidwills Cutting Road

(E)382442.491 (N)779117.539

• Viewpoint 05 Bidwills Cutting Road

(E)382420.924 (N)778838.819

• Viewpoint 06 State Highway 2

(E)380486.286 (N)780133.058



Date Printed: 07-12-2022



Viewpoint 01 - Existing



Viewpoint 01 - Proposed



Easting: 382096.308
Northing: 778438.535
Elevation: 46.00m
Height of Camera: 1.5m
Orientation of View: NW
Date of Photography: 15 Nov 2022
Time of Photography: 11:36am

Far North Solar Farm Ltd - Greytown Viewpoint 01 - Moroa Road East

5Dmk2 and a 50mm lens. Photo positions were surveyed by Hand Held GPS. Dashed white line indicates cropped viewpoint portion



Viewpoint 01 - Existing

IMAGE TO BE VIEWED AT 50cm FROM EYE FOR CORRECT VIEWING SCALE WHEN PRINTED AT A3



Easting: 382096.308 Northing: 778438.535 Elevation: 46.00m Height of Camera: 1.5m Orientation of View: NW Date of Photography: 15 Nov 2022 Time of Photography: 11:36am

Far North Solar Farm Ltd - Greytown Viewpoint 01 - Moroa Road East OTES: All photos were taken by Virtual View with a Canon 5Dmk2 and a 50mm lens. Photo positions were surveyed by Hand Held GPS.





Viewpoint 01 - Proposed

IMAGE TO BE VIEWED AT 50cm FROM EYE FOR CORRECT VIEWING SCALE WHEN PRINTED AT A3



Easting: 382096.308 Northing: 778438.535 Elevation: 46.00m Height of Camera: 1.5m Orientation of View: NW Date of Photography: 15 Nov 2022 Time of Photography: 11:36am

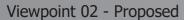
Far North Solar Farm Ltd - Greytown Viewpoint 01 - Moroa Road East OTES: All photos were taken by Virtual View with a Canon 5Dmk2 and a 50mm lens. Photo positions were surveyed by Hand Held GPS.





Viewpoint 02 - Existing







Easting: 381116.848
Northing: 777645.524
Elevation: 43.00m
Height of Camera: 1.5m
Orientation of View: NE
Date of Photography: 15 Nov 2022
Time of Photography: 10:50am

Far North Solar Farm Ltd - Greytown Viewpoint 02 - Settlement Road NOTES: All photos were taken by Virtual View with a Canon 5Dmk2 and a 50mm lens.
Photo positions were surveyed by Hand Held GPS.
Dashed white line indicates cropped viewpoint portion.





Viewpoint 02 - Existing

IMAGE TO BE VIEWED AT 50cm FROM EYE FOR CORRECT VIEWING SCALE WHEN PRINTED AT A3



Easting: 381116.848 Northing: 777645.524 Elevation: 43.00m Height of Camera: 1.5m Orientation of View: NE Date of Photography : 15 Nov 2022 Time of Photography : 10:50am

Far North Solar Farm Ltd - Greytown

Viewpoint 02 - Settlement Road

NOTES: All photos were taken by Virtual View with a Canon 5Dmk2 and a 50mm lens.





Viewpoint 02 - Proposed

IMAGE TO BE VIEWED AT 50cm FROM EYE FOR CORRECT VIEWING SCALE WHEN PRINTED AT A3



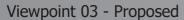
Easting: 381116.848
Northing: 777645.524
Elevation: 43.00m
Height of Camera: 1.5m
Orientation of View: NE
Date of Photography: 15 Nov 2022
Time of Photography: 10:50am

Far North Solar Farm Ltd - Greytown Viewpoint 02 - Settlement Road NOTES: All photos were taken by Virtual View with a Canon 5Dmk2 and a 50mm lens. Photo positions were surveyed by Hand Held GPS.











Easting: 381832.703 Northing: 777879.691 Elevation: 43.00m Height of Camera: 1.5m Orientation of View: NW Date of Photography: 15 Nov 2022 Time of Photography: 11:15am

Far North Solar Farm Ltd - Greytown

Viewpoint 03 - Battersea Road

NOTES: All photos were taken by Virtual View with a Canon 5Dmk2 and a 50mm lens. Photo positions were surveyed by Hand Held GPS. Dashed white line indicates cropped viewpoint portion.

5Dmk2 and a 50mm lens.
ons were surveyed by Hand Held GPS.
e indicates cropped viewpoint portion.

Version info: 0001
Date Printed: 07-12-2022



Viewpoint 03 - Existing

IMAGE TO BE VIEWED AT 50cm FROM EYE FOR CORRECT VIEWING SCALE WHEN PRINTED AT A3



Easting: 381832.703
Northing: 777879.691
Elevation: 43.00m
Height of Camera: 1.5m
Orientation of View: NW
Date of Photography: 15 Nov 2022
Time of Photography: 11:15am

Far North Solar Farm Ltd - Greytown

Viewpoint 03 - Battersea Road

OTES: All photos were taken by Virtual View with a Canon 5Dmk2 and a 50mm lens. Photo positions were surveyed by Hand Held GPS.





Viewpoint 03 - Proposed

IMAGE TO BE VIEWED AT 50cm FROM EYE FOR CORRECT VIEWING SCALE WHEN PRINTED AT A3



Easting: 381832.703
Northing: 777879.691
Elevation: 43.00m
Height of Camera: 1.5m
Orientation of View: NW
Date of Photography: 15 Nov 2022
Time of Photography: 11:15am

Far North Solar Farm Ltd - Greytown

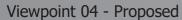
Viewpoint 03 - Battersea Road

OTES: All photos were taken by Virtual View with a Canon 5Dmk2 and a 50mm lens.
Photo positions were surveyed by Hand Held GPS.











Easting: 382442.491
Northing: 779117.539
Elevation: 48.00m
Height of Camera: 1.5m
Orientation of View: NW
Date of Photography: 15 Nov 2022
Time of Photography: 10:12am

Far North Solar Farm Ltd - Greytown Viewpoint 04 - Bidwills Cutting Road NOTES: All photos were taken by Virtual View with a Canon 5Dmk2 and a 50mm lens. Photo positions were surveyed by Hand Held GPS. Dashed white line indicates cropped viewpoint portion.





Viewpoint 04 - Existing

IMAGE TO BE VIEWED AT 50cm FROM EYE FOR CORRECT VIEWING SCALE WHEN PRINTED AT A3



Easting: 382442.491
Northing: 779117.539
Elevation: 48.00m
Height of Camera: 1.5m
Orientation of View: NW
Date of Photography: 15 Nov 2022
Time of Photography: 10:12am

Far North Solar Farm Ltd - Greytown Viewpoint 04 - Bidwills Cutting Road OTES: All photos were taken by Virtual View with a Canon 5Dmk2 and a 50mm lens. Photo positions were surveyed by Hand Held GPS.





Viewpoint 04 - Proposed

IMAGE TO BE VIEWED AT 50cm FROM EYE FOR CORRECT VIEWING SCALE WHEN PRINTED AT A3



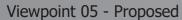
Easting: 382442.491
Northing: 779117.539
Elevation: 48.00m
Height of Camera: 1.5m
Orientation of View: NW
Date of Photography: 15 Nov 2022
Time of Photography: 10:12am

Far North Solar Farm Ltd - Greytown Viewpoint 04 - Bidwills Cutting Road OTES: All photos were taken by Virtual View with a Canon 5Dmk2 and a 50mm lens. Photo positions were surveyed by Hand Held GPS.











Easting: 382420.924 Northing: 778838.819 Elevation: 47.016m Height of Camera: 1.5m Orientation of View: W Date of Photography : 15 Nov 2022 Time of Photography : 10:33am

Far North Solar Farm Ltd - Greytown Viewpoint 05 - Bidwills Cutting Road

NOTES: All photos were taken by Virtual View with a Canon 5Dmk2 and a 50mm lens. Photo positions were surveyed by Hand Held GPS. Dashed white line indicates cropped viewpoint portion



Viewpoint 05 - Existing

IMAGE TO BE VIEWED AT 50cm FROM EYE FOR CORRECT VIEWING SCALE WHEN PRINTED AT A3



Easting: 382420.924 Northing: 778838.819 Elevation: 47.016m Height of Camera: 1.5m Orientation of View: W Date of Photography: 15 Nov 2022 Time of Photography: 10:33am

Far North Solar Farm Ltd - Greytown Viewpoint 05 - Bidwills Cutting Road OTES: All photos were taken by Virtual View with a Canon 5Dmk2 and a 50mm lens. Photo positions were surveyed by Hand Held GPS.





Viewpoint 05 - Proposed

IMAGE TO BE VIEWED AT 50cm FROM EYE FOR CORRECT VIEWING SCALE WHEN PRINTED AT A3



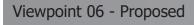
Easting: 382420.924
Northing: 778838.819
Elevation: 47.016m
Height of Camera: 1.5m
Orientation of View: W
Date of Photography: 15 Nov 2022
Time of Photography: 10:33am

Far North Solar Farm Ltd - Greytown Viewpoint 05 - Bidwills Cutting Road OTES: All photos were taken by Virtual View with a Canon 5Dmk2 and a 50mm lens. Photo positions were surveyed by Hand Held GPS.











Easting: 380486.286 Northing: 780133.058 Elevation: 59.443m Height of Camera: 1.5m Orientation of View: SE Date of Photography: 15 Nov 2022 Time of Photography: 14:35pm

Far North Solar Farm Ltd - Greytown Viewpoint 06 - State Highway 2 NOTES: All photos were taken by Virtual View with a Canon 5Dmk2 and a 50mm lens. Photo positions were surveyed by Hand Held GPS. Dashed white line indicates cropped viewpoint portion.





Viewpoint 06 - Existing

IMAGE TO BE VIEWED AT 50cm FROM EYE FOR CORRECT VIEWING SCALE WHEN PRINTED AT A3



Easting: 380486.286
Northing: 780133.058
Elevation: 59.443m
Height of Camera: 1.5m
Orientation of View: SE
Date of Photography: 15 Nov 2022
Time of Photography: 14:35pm

Far North Solar Farm Ltd - Greytown

Viewpoint 06 - State Highway 2

NOTES: All photos were taken by Virtual View with a Canon 5Dmk2 and a 50mm lens. Photo positions were surveyed by Hand Held GPS.





Viewpoint 06 - Proposed

IMAGE TO BE VIEWED AT 50cm FROM EYE FOR CORRECT VIEWING SCALE WHEN PRINTED AT A3



Easting: 380486.286
Northing: 780133.058
Elevation: 59.443m
Height of Camera: 1.5m
Orientation of View: SE
Date of Photography: 15 Nov 2022
Time of Photography: 14:35pm

Far North Solar Farm Ltd - Greytown Viewpoint 06 - State Highway 2 NOTES: All photos were taken by Virtual View with a Canon 5Dmk2 and a 50mm lens. Photo positions were surveyed by Hand Held GPS.

